

Illicit Drug Toxicity Deaths in BC January 1, 2011 – September 30, 2021

This report summarizes all unintentional illicit drug toxicity deaths in British Columbia (accidental and undetermined) that occurred between January 1, 2011, and September 30, 2021, inclusive. It includes confirmed and suspected illicit toxicity deaths (inclusion criteria below). *Please note that data is subject to change as investigations are concluded.* https://www2.gov.bc.ca/gov/content/life-events/death/coroners-service/statistical-reports

Inclusion Criteria: The illicit drug toxicity category includes the following:

- Street drugs (Controlled and illegal drugs: heroin, cocaine, MDMA, methamphetamine, illicit fentanyl etc.).
- Medications not prescribed to the decedent but obtained/purchased on the street, from unknown means or where origin of drug not known.
- Combinations of the above with prescribed medications.

Note: 2021 data is up to the month of September. Due to the short time frame, rates, numbers, and percentages should be interpreted with caution and are subject to change as investigations are completed.

2021 Summary

- In August 2021, there were 181 suspected illicit drug toxicity deaths. This is the largest number of suspected deaths ever recorded in the month of August.
- In September 2021, there were 152 suspected illicit drug toxicity deaths. This is the largest number of suspected deaths ever recorded in the month of September.
- The 1,534 suspected illicit drug toxicity deaths between January and September 2021 are
 the highest ever recorded in the first nine months of a calendar year and represent a 24%
 increase over the number of deaths recorded between January and September 2020 (1,240).
- The number of illicit drug toxicity deaths in August and September 2021 equate to about 5.5 deaths per day.
- In 2021, 71% of those dying were aged 30 to 59. Males accounted for 79% of deaths in 2021.
- The townships experiencing the highest number of illicit drug toxicity deaths in 2021 are Vancouver, Surrey, and Victoria.
- By Health Authority (HA), in 2021, the highest number of illicit drug toxicity deaths were in Fraser and Vancouver Coastal Health Authorities (523 and 417 deaths, respectively), making up 61% of all such deaths during this period.

- By Health Authority (HA), in 2021, the highest **rates** were in Vancouver Coastal Health (45 deaths per 100,000 individuals) and Northern Health (43 per 100,000). Overall, the rate in BC is 39 deaths per 100,000 individuals in 2021.
- By Health Service Delivery Area (HSDA), in 2021, the highest **rates** were in Vancouver, Thompson Cariboo, Northwest, North Vancouver Island, and Fraser East.
- By Local Health Area (LHA), in 2021, the highest rates were in Upper Skeena, Lillooet, Merritt, North Thompson, and Hope. Note: LHA rates will be updated every four months.
- In 2021, 84% of illicit drug toxicity deaths occurred inside (56% in private residences and 28% in other residences including social and supportive housing, SROs, shelters, and hotels and other indoor locations) and 14% occurred outside in vehicles, sidewalks, streets, parks, etc.
- In Vancouver Coastal, other residences (48%) were the most common place of illicit drug toxicity deaths followed by private residences (35%) between 2018 and 2021 (see Table 3, Page 5).
- No deaths have been reported at supervised consumption or drug overdose prevention sites.²

Trends

- Male illicit drug toxicity death rates have remained at a high rate, while female rates have remained relatively stable (see Figure 4, Page 8).
- Illicit drug toxicity death rates among 19+ years have remained high, while rates among 0-18 years remain stable (see Figure 6, Page 10).
- The proportion of deaths that are 50+ years of age has steadily increased year after year for the past 6 years. In 2021, 38% of deaths were 50 years or over (see Figure 5, Page 9).
- Illicit drug toxicity death rates for all health authority rates remain high (see Figure 7, Page 13).

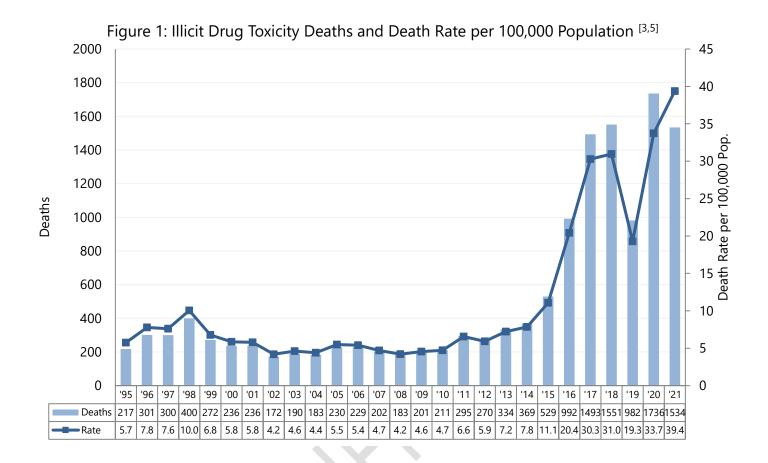


Table 1: Illicit	Drug T	oxicity	Deaths	by Mon	th, Briti	sh Colu	mbia, 2	011-202	.1 ^[3]		
Month	2011	2012	2013	2014	2015	2016	2017	2018	2019	2020	2021
Jan	24	20	20	23	43	85	147	134	94	80	185
Feb	24	17	21	38	31	58	124	108	85	76	167
Mar	25	25	33	28	32	76	130	158	117	117	165
Apr	27	31	31	29	34	72	154	135	82	124	175
May	22	19	28	40	41	51	149	118	88	177	167
Jun	22	25	25	29	34	71	129	116	74	186	163
Jul	33	29	39	25	40	74	122	148	73	182	179
Aug	22	20	21	37	53	65	127	124	84	160	181
Sep	22	16	28	32	50	63	97	136	62	138	152
Subtotal	221	202	246	281	358	615	1,179	1,177	759	1,240	1,534
Oct	23	19	19	35	53	76	98	118	79	174	_
Nov	27	28	31	28	52	140	112	131	82	164	_
Dec	24	21	38	25	66	161	104	125	62	158	-
Total	295	270	334	369	529	992	1,493	1,551	982	1,736	1,534
Average	24.6	22.5	27.8	30.8	44.1	82.7	124.4	129.3	81.8	144.7	170.4

Comparison to Other Common Causes of Unnatural Deaths from 2010 to 2020:

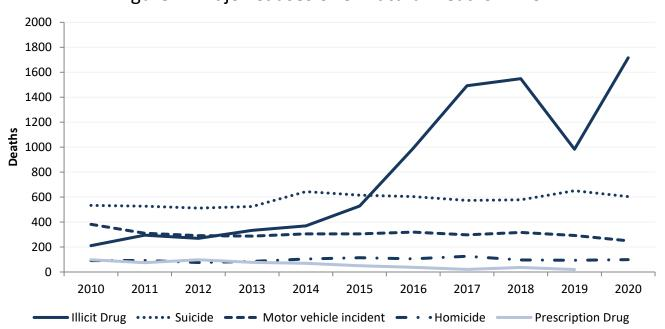


Figure 2: Major Causes of Unnatural Deaths in BC

^{*}Data is preliminary and subject to change. Prescription drug toxicity deaths (accidental and undetermined) include cases where only a prescription drug is involved and reported for closed investigations only to 2019.

BC Data by Place of Injury

Table 2: Illicit Drug Toxicity Death	ns by Place of I	njury, BC, 2018	-2021 ^[3]	
	2018	2019	2020	2021
Inside:				
Private Residence	925 (59.6%)	566 (57.6%)	979 (56.4%)	855 (55.7%)
Other Residence	372 (24.0%)	259 (26.4%)	457 (26.3%)	395 (25.8%)
Correctional facility/police cell	5 (0.3%)	4 (0.4%)	5 (0.3%)	4 (0.3%)
Medical facility	5 (0.3%)	5 (0.5%)	5 (0.3%)	7 (0.5%)
Occupational site	6 (0.4%)	5 (0.5%)	5 (0.3%)	7 (0.5%)
Public building				
Public washroom	23 (1.5%)	11 (1.1%)	6 (0.4%)	7 (0.5%)
Other area of building	17 (1.1%)	7 (0.7%)	15 (0.9%)	15 (1.0%)
Outside	188 (12.1%)	117 (11.9%)	244 (14.1%)	226 (14.7%)
Unknown	10 (0.7%)	8 (0.8%)	20 (1.2%)	18 (1.2%)
Total	1,551	982	1,736	1,534

Table 3: Illicit Drug Toxicity Deaths by Place of Injury and Health Authority, BC, 2018-2021 ^[3]												
	Interior	Fraser	Vancouver Coastal	Vancouver Island	Northern							
Inside:												
Private Residence	588 (64.1%)	1,376 (70.7%)	572 (35.2%)	534 (58.2%)	255 (64.6%)							
Other Residence	183 (19.9%)	231 (11.9%)	778 (47.8%)	219 (23.9%)	72 (18.2%)							
Other Inside	31 (3.4%)	70 (3.6%)	35 (2.2%)	18 (2.0%)	10 (2.5%)							
Outside	109 (11.9%)	247 (12.7%)	227 (14.0%)	137 (14.9%)	55 (13.9%)							
Unknown	7 (0.8%)	22 (1.1%)	15 (0.9%)	9 (1.0%)	3 (0.8%)							
Total	918	1,946	1,627	917	395							

<u>Private Residence</u> – includes driveways garages, trailer homes and either decedent's own or another's residence.

<u>Other Residence</u> – includes hotels, motels, rooming houses, SRO (single room occupancy, shelters, social/supportive housing etc.)

Medical facility – includes hospitals, community care facilities, etc

Occupational site – includes locations where the decedent was at their place of work.

<u>Public buildings</u> – includes restaurants, community centres, businesses, clinics, etc.

Outside – includes vehicles, streets, sidewalks, parking lots, public parks, wooded areas, and campgrounds

BC Data by Drugs Involved:

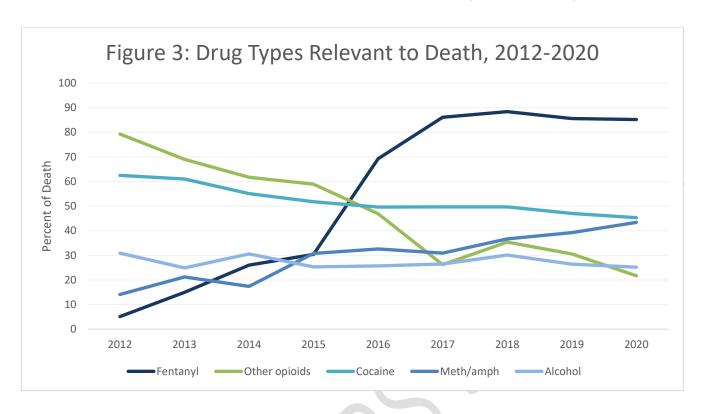
- Preliminary data suggests that the proportion of illicit drug toxicity deaths for which illicit
 fentanyl was detected (alone or in combination with other drugs) was approximately 84% in
 2021 and 86% in 2020. 2021 data will change as further toxicology results are received.
- Post-mortem toxicology results suggest that there has been a greater number of cases with extreme fentanyl concentrations after Apr 2020 compared with previous months (concentrations exceeded >50ug/L (micrograms/litre)).
 - From Apr 2020 Aug 2021, approximately 13% of cases had extreme fentanyl concentrations as compared to 8% from Jan 2019 to Mar 2020.
- Carfentanil has been detected in 137 suspected illicit drug toxicity deaths in 2021 (Jan-Sep) and 65 deaths in 2020. This is subject to change as further toxicology results are received.
- A review of <u>completed cases</u> from 2018-21 indicates that the top four detected drugs relevant to illicit drug toxicity deaths were fentanyl (87%), cocaine (48%), methamphetamine/amphetamine (39%), and other opioids (30%).
- Among the drug types involved in <u>completed</u> illicit drug toxicity death investigations, illicit fentanyl has increased from 5% in 2012 to 85% in 2020. Methamphetamine has also increased from 14% in 2012 to 43% in 2020. Cocaine and other opioids have steadily declined from 2012 to 2020; however, cocaine was involved in 45% of illicit drug toxicity deaths in 2020.

Table 5: Top Drugs Involved Among I	llicit Drug Toxicity Deaths, 2018-21
Drug Detected	BC (n=2,561)
Illicit fentanyl & analogues	87.0%
Cocaine	47.9%
Methamphetamine/amphetamine	39.2%
Other opioids	29.7%
Ethyl alcohol	28.0%
Benzodiazepines	7.3%
Other stimulants	3.0%

Notes:

Drugs involved are noted by the coroner as being relevant to the death (this data is only available for concluded investigations). Data does not indicate when a substance was taken.

Fentanyl & analogues includes fentanyl, acetylfentanyl, 3-methylfentanyl, furanylfentanyl, carfentanil, cyclopropyl fentanyl, methoxyacetylfentanyl, 4-fluoroisobutyryl fentanyl, and norfentanyl. Meth/amph includes methamphetamine and amphetamine. Other opioids include heroin, codeine, oxycodone, morphine, hydromorphine, methadone, etc but excludes fentanyl and analogues. Other stimulants include MDMA, MDA, paramethoxymethamphetamine, paramethoxyamphetamine, pseudophedrine, methylbenzodioxylbutamine, methylone, methylphenidate, caffeine, and ephedrine.



Income Assistance Week:

Table 4: Illicit Dr 2020-2021 ^[3,4]	ug To	xicity [Deaths	per d	lay by	Incom	ie Assi	istance	e Payr	nent \	Week,		
	Oct	Nov	Dec	Jan	Feb	Mar	Apr	May	Jun	Jul	Aug	Sep	Avg
Income Assistance Payment Week (Wed-Sun)	6.6	7.2	5.8	7.0	6.6	5.4	5.8	5.4	7.0	6.4	6.8	8.4	6.5
All other days of the month	5.4	5.1	5.0	5.8	5.8	5.3	5.8	5.4	5.1	5.7	5.7	4.4	5.4
Total	5.6	5.5	5.1	6.0	6.0	5.3	5.8	5.4	5.4	5.8	5.8	5.1	5.6

More illicit drug toxicity deaths occurred during the days following income assistance payment (Wed-Sun) than all other days in 2020-21. Income assistance payment dates can be found at https://www2.gov.bc.ca/gov/content/family-social-supports/income-assistance/payment-dates.

BC Data by Sex/Age:

Table 6: Illicit Drug Toxicity Deaths by Sex, 2011-2021 ^[3]												
Sex	2011	2012	2013	2014	2015	2016	2017	2018	2019	2020	2021	
Female	82	76	79	86	106	199	270	315	237	328	324	
Male	213	194	255	283	423	793	1,223	1,236	745	1,408	1,210	
Total	295	270	334	369	529	992	1,493	1,551	982	1,736	1,534	

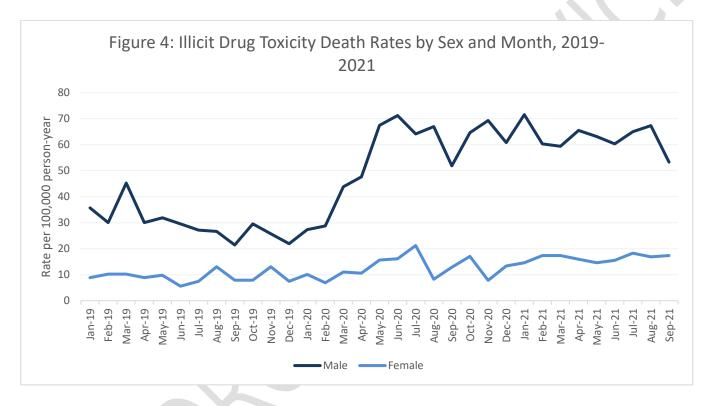


Table 7: Illi	cit Dru	g Toxici	ty Deatl	hs by Ag	ge Grou	p, 2011	-2021 ^[3]				
Age Group	2011	2012	2013	2014	2015	2016	2017	2018	2019	2020	2021
<19	4	5	6	3	5	12	25	18	13	18	22
19-29	75	61	94	83	117	204	273	300	170	307	213
30-39	75	61	77	101	137	261	399	396	273	409	375
40-49	77	67	74	85	130	232	355	345	217	406	334
50-59	54	56	62	73	110	230	313	360	215	393	383
60-69	10	19	21	24	29	50	121	124	90	187	185
70-79	0	1	0	0	1	3	7	8	4	16	21
Unknown	0	0	0	0	0	0	0	0	0	0	1
Total	295	270	334	369	529	992	1,493	1,551	982	1,736	1,534

Table 8: Illicit	t Drug To	oxicity D	eaths by	Age Gr	oup and	Month,	2021 ^[3]		
Age Group	Jan	Feb	Mar	Apr	May	June	July	Aug	Sep
<19	0	2	2	4	3	3	5	2	1
19-29	31	23	23	25	27	17	15	26	26
30-39	43	35	45	37	38	42	54	46	35
40-49	38	35	38	38	34	31	46	41	33
50-59	48	41	35	47	50	47	37	40	38
60-69	24	27	18	24	12	22	19	23	16
70-79	1	4	4	0	3	1	2	3	3
Unknown	0	0	0	0	0	0	1	0	0
Total	185	167	165	175	167	163	179	181	152

Figure 5: Illicit Drug Toxicity Deaths by Age Group, 2011-2021

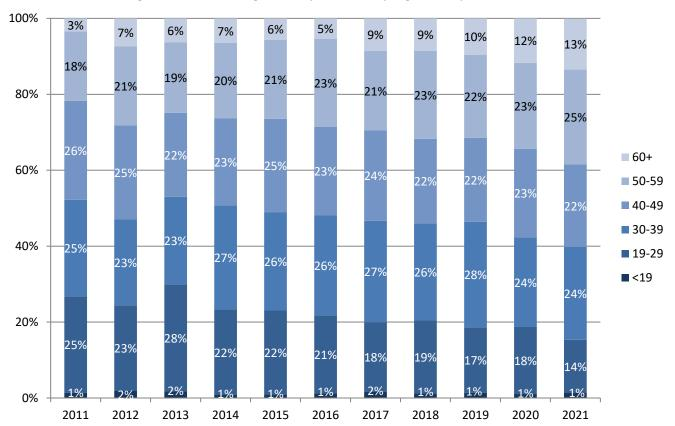
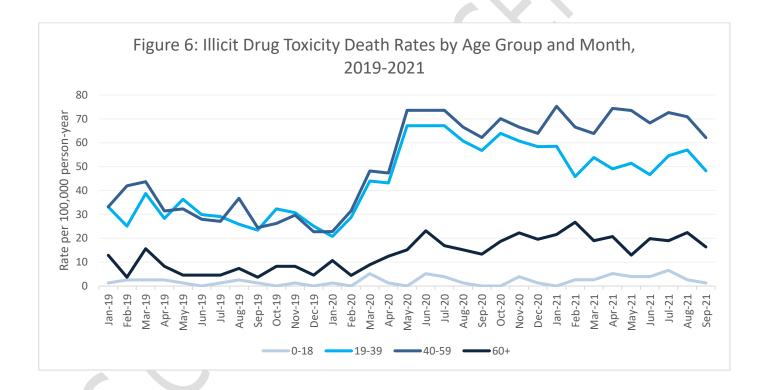


Table 9: Ag	je-Spec	ific Illici	t Drug	Toxicity	Death I	Rates pe	er 100,00	00, 2011	-2021 ^{[3}	,5]	
Age Group	2011	2012	2013	2014	2015	2016	2017	2018	2019	2020	2021
<19	0.4	0.6	0.7	0.3	0.6	1.3	2.7	1.9	1.4	1.9	3.2
19-29	11.1	8.8	13.5	11.7	16.5	28.5	37.5	40.1	22.2	40.3	37.5
30-39	12.6	10.1	12.6	16.1	21.4	39.7	59.0	56.8	37.9	55.2	65.8
40-49	11.4	10.0	11.1	12.9	19.9	35.5	54.6	53.2	33.5	62.5	68.1
50-59	8.0	8.1	8.8	10.1	15.0	31.1	42.6	49.4	29.6	54.5	71.2
60-69	2.0	3.7	3.9	4.2	4.9	8.1	19.2	19.2	13.6	27.7	35.8
70-79	0.0	0.3	0.0	0.0	0.3	0.9	1.9	2.0	1.0	3.7	6.1
Total	6.6	5.9	7.2	7.8	11.1	20.4	30.3	31.0	19.3	33.7	39.4

^{*2021} rates should be interpreted with caution due to small numbers.



BC Data by Township of Injury:

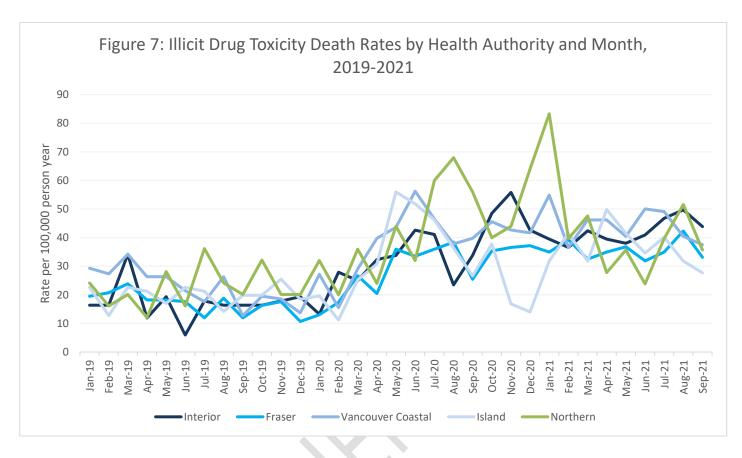
Table 10: Illicit Dru	ug Toxi	city De	aths by	y Top T	ownship	s of Inju	ıry in 202	21, 2011	-2021 ^[3]		
Township	2011	2012	2013	2014	2015	2016	2017	2018	2019	2020	2021
Vancouver	69	65	80	102	138	231	374	396	244	414	355
Surrey	42	44	36	44	76	118	181	213	119	218	188
Victoria	17	18	25	20	23	68	95	97	61	121	103
Abbotsford	16	7	10	7	27	40	52	41	45	66	60
Burnaby	10	10	13	11	15	40	44	49	29	57	58
Kelowna	14	8	12	12	20	47	73	56	34	60	50
Kamloops	2	5	8	7	7	44	38	47	26	60	50
Chilliwack	8	8	6	6	10	13	21	37	21	35	39
Prince George	6	10	7	10	12	18	24	51	25	58	35
Langley	10	5	10	10	10	31	36	33	23	38	33
New Westminster	6	3	5	9	12	10	24	37	20	35	33
Maple Ridge	4	5	10	14	29	28	33	29	13	37	31
Nanaimo	8	6	20	16	18	30	56	37	27	38	30
Vernon	7	1	11	6	8	12	24	23	14	27	26
Richmond	4	1	3	3	6	14	28	12	12	18	23
Other Township	72	74	78	92	118	248	390	393	269	454	420
Total	295	270	334	369	529	992	1,493	1,551	982	1,736	1,534

Health Authority Data:

Table 11: Illicit Drug Toxicity Deaths by Health Authority, 2011-2021 ^[3,6]												
НА	2011	2012	2013	2014	2015	2016	2017	2018	2019	2020	2021	
Interior	38	31	54	47	64	168	246	234	140	286	258	
Fraser	115	104	106	126	208	334	492	522	327	574	523	
Vancouver Coastal	81	72	95	120	160	276	447	450	280	480	417	
Island	45	45	60	55	72	162	242	244	168	266	239	
Northern	16	18	19	21	25	52	66	101	67	130	97	
BC	295	270	334	369	529	992	1,493	1,551	982	1,736	1,534	

Table 12: Illicit Dru	ıg Tox	icity D	eath Ra	ates by	Health	Authoi	rity per	100,000	, 2011-	2021 ^{[3,5}	,6]
НА	2011	2012	2013	2014	2015	2016	2017	2018	2019	2020	2021
Interior	5.3	4.3	7.4	6.3	8.4	21.9	31.5	29.4	17.3	35.0	41.9
Fraser	7.0	6.2	6.2	7.3	11.8	18.6	26.8	27.9	17.1	29.7	35.6
Vancouver Coastal	7.3	6.4	8.3	10.4	13.7	23.3	37.4	37.2	22.8	38.8	44.6
Island	6.0	5.9	7.8	7.0	9.0	19.9	29.5	29.2	19.8	31.0	36.8
Northern	5.7	6.3	6.5	7.1	8.5	17.8	22.5	34.1	22.4	43.3	42.8
ВС	6.6	5.9	7.2	7.8	11.1	20.4	30.3	31.0	19.3	33.7	39.4

^{*2021} rates should be interpreted with caution due to small numbers.



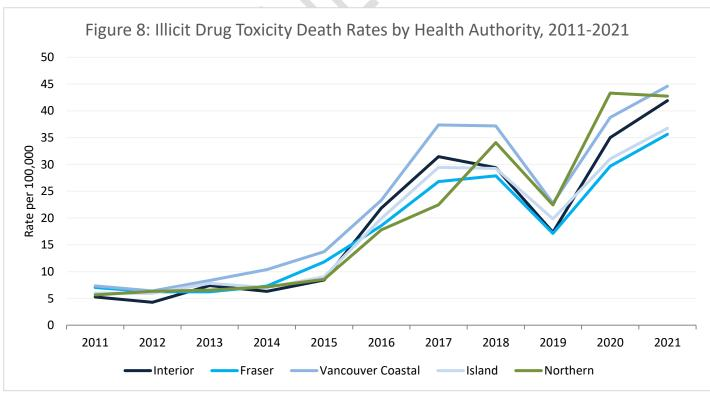


Table 13: Illicit Drug Toxicity Deaths by Month of Death and Health Authority and Township, 2020-2021^[3,6]

2020-202				Health Autho			To	ownship	
Year	Month	Interior	Fraser	Vancouver Coastal	Vancouver Island	Northern	Vancouver	Surrey	Victoria
2020	Jan	9	21	28	14	8	25	9	8
	Feb	19	28	16	8	5	14	11	2
	Mar	17	43	30	18	9	24	16	9
	Apr	22	33	41	22	6	35	17	10
	May	23	58	45	40	11	39	24	22
	Jun	29	54	58	37	8	54	18	16
	Jul	28	58	48	33	15	43	21	17
	Aug	16	62	39	26	17	33	17	11
	Sep	23	41	41	19	14	34	16	7
	Oct	33	57	47	27	10	42	22	13
	Nov	38	59	44	12	11	35	19	4
	Dec	29	60	43	10	16	36	28	2
2021	Jan	27	57	57	23	21	46	19	15
	Feb	25	64	38	30	10	33	27	13
	Mar	29	53	48	23	12	38	13	11
	Apr	27	57	48	36	7	42	24	16
	May	26	60	42	30	9	40	24	12
	Jun	28	52	52	25	6	41	15	8
	Jul	32	57	51	29	10	45	19	13
	Aug	34	69	42	23	13	39	26	8
	Sep	30	54	39	20	9	31	21	7
Total		544	1097	897	505	227	769	406	224
Average		25.9	52.2	42.7	24.0	10.8	36.6	19.3	10.7

Table 14: Illicit Drug Toxic	city De	aths by	Health	ı Servi	es Del	ivery A	rea (HS	DA), 20°	11-2021	[3,6]	
HSDA	2011	2012	2013	2014	2015	2016	2017	2018	2019	2020	2021
East Kootenay	1	2	4	4	2	13	7	6	1	18	17
Kootenay Boundary	4	4	2	3	6	11	17	14	14	21	21
Okanagan	28	16	33	27	43	77	155	129	84	146	116
Thompson Cariboo	5	9	15	13	13	67	67	85	41	101	104
Fraser East	31	20	20	16	42	67	104	97	85	121	119
Fraser North	25	30	35	51	73	105	148	153	85	176	166
Fraser South	59	54	51	59	93	162	240	272	157	277	238
Richmond	4	1	3	3	6	14	28	12	12	18	23
Vancouver	69	65	80	102	138	231	374	396	244	414	355
North Shore/Coast Garibaldi	8	6	12	15	16	31	45	42	24	48	39
South Vancouver Island	17	21	26	23	26	78	106	122	74	136	113
Central Vancouver Island	17	20	25	25	33	57	99	92	65	98	75
North Vancouver Island	11	4	9	7	13	27	37	30	29	32	51
Northwest	1	0	6	2	6	10	8	14	16	16	30
Northern Interior	8	12	8	11	15	24	35	63	34	84	47
Northeast	7	6	5	8	4	18	23	24	17	30	20
Total	295	270	334	369	529	992	1,493	1,551	982	1,736	1,534

Table 15: Illicit Drug Toxicity Deaths by HSDA and Month, 2021 ^[3,6]									
HSDA	Jan	Feb	Mar	Apr	May	Jun	Jul	Aug	Sep
East Kootenay	1	2	1	1	2	2	5	2	1
Kootenay Boundary	6	1	3	1	0	2	4	1	3
Okanagan	13	9	10	16	9	14	14	17	14
Thompson Cariboo	7	13	15	9	15	10	9	14	12
Fraser East	12	12	21	8	13	12	16	15	10
Fraser North	20	21	17	22	16	19	17	21	13
Fraser South	25	31	15	27	31	21	24	33	31
Richmond	4	0	5	2	0	8	1	1	2
Vancouver	46	33	38	42	40	41	45	39	31
North Shore/Coast Garibaldi	7	5	5	4	2	3	5	2	6
South Vancouver Island	16	13	13	17	13	9	14	9	9
Central Vancouver Island	5	9	7	10	12	10	8	7	7
North Vancouver Island	2	8	3	9	5	6	7	7	4
Northwest	7	1	2	3	0	3	7	5	2
Northern Interior	9	6	7	1	7	3	2	7	5
Northeast	5	3	3	3	2	0	1	1	2
Total	185	167	165	175	167	163	179	181	152

Table 16: Illicit Drug To 2011-2021 ^[3,5,6]	xicity	Death	Rates	by Hea	alth Se	rvices	Delive	ry Area	a per 1	00,000),
HSDA	2011	2012	2013	2014	2015	2016	2017	2018	2019	2020	2021
East Kootenay	1.3	2.6	5.1	5.0	2.4	15.7	8.4	7.1	1.2	20.7	26.1
Kootenay Boundary	5.1	5.1	2.5	3.8	7.4	13.5	20.7	16.8	16.7	25.0	33.3
Okanagan	8.1	4.6	9.3	7.5	11.6	20.5	40.3	32.9	21.1	36.1	37.9
Thompson Cariboo	2.3	4.1	6.8	5.8	5.8	29.3	28.9	35.9	17.1	41.9	57.3
Fraser East	10.9	6.9	6.8	5.4	13.8	21.6	32.9	29.9	25.7	36.1	47.0
Fraser North	4.0	4.8	5.5	7.9	11.1	15.7	21.8	22.2	12.2	24.9	31.1
Fraser South	8.0	7.2	6.6	7.5	11.6	19.7	28.6	31.7	17.9	31.0	35.0
Richmond	2.0	0.5	1.5	1.5	3.0	6.7	13.4	5.7	5.6	8.3	14.0
Vancouver	10.9	10.0	12.2	15.3	20.6	34.0	54.3	56.8	34.3	57.8	65.6
North Shore/Coast Garibaldi	2.9	2.1	4.2	5.2	5.5	10.4	15.0	13.9	7.9	15.7	17.0
South Vancouver Island	4.6	5.6	6.9	6.0	6.6	19.4	26.1	29.5	17.6	32.0	34.9
Central Vancouver Island	6.5	7.6	9.4	9.2	11.9	20.1	34.6	31.7	22.1	33.0	33.4
North Vancouver Island	9.2	3.3	7.4	5.6	10.3	21.2	28.7	22.8	21.8	23.7	50.0
Northwest	1.4	0.0	8.1	2.7	8.0	13.4	10.7	18.6	21.1	20.9	51.9
Northern Interior	5.6	8.4	5.5	7.5	10.3	16.3	23.7	42.0	22.5	55.3	40.9
Northeast	10.4	8.7	7.0	11.0	5.6	25.4	32.4	33.6	23.7	41.8	36.8
Total	6.6	5.9	7.2	7.8	11.1	20.4	30.3	31.0	19.3	33.7	39.4

^{*2021} rates should be interpreted with caution due to small numbers.

New Table 17: Illicit Drug Toxicity Death Rates (per 100,000 person-years) by Top Local Health Areas (LHA) in 2021, 2016-2021^[3,5,6]

Please note that 2021 data is from Jan-Aug. Due to small numbers of deaths and population size rates in LHAs, rates may be difficult to interpret and change from month to month.

						2021	No. of Deaths
	2016	2017	2018	2019	2020	(Jan-Aug)	2021 (Jan-Aug)
Upper Skeena	0.0	0.0	44.6	44.2	0.0	197.6	6
Lillooet	0.0	47.1	47.7	24.5	74.4	147.9	4
Merritt	70.6	79.1	43.1	25.5	16.8	112.4	9
North Thompson	0.0	23.5	46.1	23.2	46.2	103.8	3
Норе	23.5	47.0	45.9	56.5	67.2	84.4	5
Kettle Valley	27.6	27.9	0.0	0.0	27.3	82.9	2
Powell River	34.1	24.5	38.9	24.2	57.7	79.2	11
Enderby	13.2	13.1	52.3	0.0	63.7		4
Terrace	18.9	14.2	28.1	32.3	45.6	74.9	11
Nechako	6.0	6.1	12.2	6.1	30.6	72.8	8
Cranbrook	7.3	11.0	7.2	0.0	35.5	69.3	13
Peace River South	10.7	63.9	35.3	28.2	17.7	68.6	13
Vancouver	34.0	54.3	56.8	34.3	57.8	67.3	324
South Cariboo	29.6	14.7	29.2	14.5	14.5	65.6	3
Greater Campbell River	33.7	42.2	30.5	30.1	31.9	60.3	19
100 Mile House	0.0	6.7	20.1	13.4	13.2	59.6	6
Penticton	16.0	36.6	35.9	49.0	37.6	59.3	18
Princeton	0.0	122.0	99.9	19.9	39.3	58.8	2
Greater Victoria	29.0	41.5	42.7	24.9	49.4	58.4	97
Kamloops	39.7	34.1	41.2	22.3	52.9	57.7	49
New Westminster	13.5	31.5	47.3	24.9	42.4	57.2	32
Chilliwack	14.3	24.1	37.1	21.1	33.1	51.8	37
Smithers	5.9	11.7	34.9	17.3	5.7	50.7	6
Castlegar	21.0	13.9	0.0	33.9	20.2	50.1	5
Abbotsford	27.0	34.3	26.3	28.1	40.8	49.7	54
Comox Valley	15.8	24.2	21.0	16.5	19.0	48.3	24
Surrey	25.5	38.0	43.7	23.7	42.5	48.2	167
Revelstoke	0.0	0.0	68.3	0.0	42.8	47.9	3
Vernon	20.2	42.6	35.1	19.4	39.6	44.8	22
Alberni/Clayoquot	15.5	36.8	39.4	32.9	32.5	44.3	10
Prince George	19.1	26.8	52.7	25.1	59.3	44.0	31
Cowichan Valley West	15.3	15.2	30.0	29.6	0.0	43.4	2
Kootenay Lake	0.0	0.0	0.0	0.0	28.1	42.4	1

New Table 17: Illicit Drug Toxicity Death Rates (per 100,000 person-years) by Top Local Health Areas (LHA) in 2021, 2016-2021^[3,5,6]

Please note that 2021 data is from Jan-Aug. Due to small numbers of deaths and population size rates in LHAs, rates may be difficult to interpret and change from month to month.

	2016	2017	2018	2019	2020	2021	No. of Deaths
Marala Distance (Dist	20.2	22.2	27.0	142	25.0	(Jan-Aug)	2021 (Jan-Aug)
Maple Ridge/Pitt	30.3	32.2	27.0	14.3	35.0	40.2	30
Meadows	155	27.2	246	11 5	20.2	40.1	7
Cariboo/Chilcotin	15.5	27.2	34.6	11.5	38.2	40.1	7
Sunshine Coast	9.6	22.4	19.0	9.5	22.1	37.7	8
Vancouver Island North	8.5	8.5	8.5	25.2	16.7	37.5	3
Greater Nanaimo	26.4	50.2	33.1	23.3	34.6	35.5	29
Cowichan Valley South	14.7	21.1	44.9	19.1	33.2	35.4	15
Central Okanagan	26.3	43.7	31.8	19.2	36.4	34.7	52
Mission	17.7	38.9	27.6	25.2	25.2	34.4	11
Grand Forks	0.0	44.5	88.4	33.1	32.9	33.3	2
Salmon Arm	17.1	14.1	13.8	5.5	27.2	32.6	8
Kitimat	10.4	0.0	0.0	0.0	10.6	31.2	2
Burnaby	16.4	17.9	19.6	11.4	22.1	30.6	53
Fort Nelson	17.4	36.5	0.0	0.0	58.7	29.2	1
Oceanside	14.2	20.3	14.0	15.9	35.3	29.2	10
Agassiz/Harrison	29.6	58.0	9.4	9.3	18.6	27.6	2
Nelson	18.9	14.9	7.4	7.3	25.6	27.2	5
Keremeos	0.0	56.3	55.6	36.7	72.3	26.9	1
Langley	20.6	23.3	20.9	14.4	23.5	22.8	25
Tri-Cities	9.4	18.1	14.8	7.9	17.7	22.2	38
Trail	9.9	24.7	9.8	14.5	19.4	21.8	3
Southern Okanagan	5.0	14.8	24.3	9.5	14.3	21.3	3
Prince Rupert	28.3	14.1	0.0	14.0	20.9	20.8	2
Quesnel	4.1	28.9	24.6	24.6	69.6	18.4	3
Southern Gulf Islands	12.4	0.0	6.1	12.1	12.3	18.3	2
Delta	10.1	18.5	18.2	12.6	16.9	17.1	13
Peace River North	37.7	8.0	37.0	23.6	57.3	15.5	4
Kimberley	31.3	0.0	20.3	0.0	0.0	14.8	1
Richmond	6.7	13.4	5.7	5.6	8.3	14.4	21
Cowichan Valley North	25.5	24.8	14.7	19.4	29.0	14.4	2
Windermere	40.4	29.9	9.8	0.0	28.2	14.2	1
Howe Sound	7.5	18.9	13.9	2.3	4.6	13.7	4

New Table 17: Illicit Drug Toxicity Death Rates (per 100,000 person-years) by Top Local Health Areas (LHA) in 2021, 2016-2021^[3,5,6]

Please note that 2021 data is from Jan-Aug. Due to small numbers of deaths and population size rates in LHAs, rates may be difficult to interpret and change from month to month.

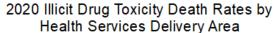
	2016	2017	2018	2019	2020	2021 (Jan-Aug)	No. of Deaths 2021 (Jan-Aug)
West Vancouver/Bowen Island	7.6	9.6	11.4	5.7	11.4	11.4	4
Creston	7.6	0.0	0.0	0.0	7.5	11.3	1
Western Communities	2.5	3.6	12.7	2.2	7.6	6.3	4
North Vancouver	9.5	12.8	10.7	7.9	13.8	5.9	6
South Surrey/White Rock	2.0	3.0	5.8	0.9	1.9	2.8	2
Saanich Peninsula	7.4	5.9	10.2	13.0	7.1	2.1	1
Arrow Lakes	0.0	21.3	42.3	21.1	41.4	0.0	0
Armstrong/Spallumcheen	9.4	9.3	9.2	0.0	27.1	0.0	0
Haida Gwaii	0.0	22.5	0.0	44.4	21.7	0.0	0
Fernie	12.6	0.0	0.0	6.0	17.8	0.0	0
Summerland	0.0	31.5	15.6	7.7	15.2	0.0	0
Golden	14.0	13.7	13.5	0.0	13.1	0.0	0
Burns Lake	45.5	0.0	15.3	15.3	0.0	0.0	0

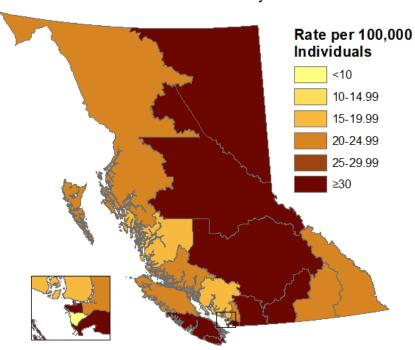
Note: *Numbers have been suppressed. Table will be updated every four months due to small numbers. LHAs with small populations have been omitted. 2021 rates should be interpreted with caution due to small numbers.

Notes:

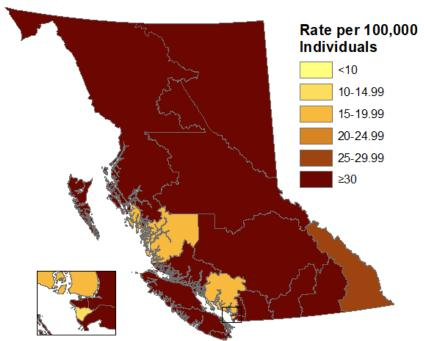
- 1. The BCCS operates in a live database environment. Some data for more recent years is based on preliminary circumstances and is subject to change as investigations are concluded. Data are not directly comparable to published counts from previous years.
- 2. This does not include circumstances where the injury event occurred at an overdose prevention site and death occurred in hospital.
- 3. 2021 data includes January 1, 2021 to September 30, 2021.
- 4. Date of death was used in tables where date of injury was unknown.
- 5. Population estimates were taken from: https://www.bcstats.gov.bc.ca/apps/PopulationProjections.aspx
- 6. Health Region breakdowns can be found at: http://www2.gov.bc.ca/gov/content/data/geographic-data-services/land-use/administrative-boundaries/health-boundaries

Figure 9: Illicit Drug Toxicity Death Rate Maps by Health Services Delivery Area





2021 Illicit Drug Toxicity Death Rates by Health Services Delivery Area



References for health regions can be found at: http://www2.gov.bc.ca/gov/content/data/geographic-data-services/land-use/administrative-boundaries/health-boundaries

Township Name Health Authority Health Services Delivery Area 100 Mille House Interior Thompson Cariboo Shuswap 150 Mile Ranch Interior Thompson Cariboo Shuswap 150 Mile House Interior Thompson Cariboo Shuswap Abbotsford Fraser Fraser East Fraser East Alert Bay Vancouver Island North Vancouver Island Armstrong Interior Okanagan Arras Northern Northeast Beasley Interior Kootenay Boundary Beaver Falls Interior Kootenay Boundary Blue River Interior Thompson Cariboo Shuswap Bownen Island Vancouver Coastal North Shore/Coast Garibaldi Bowser Vancouver Island Central Vancouver Island Paraser Fraser North Northern Interior Thompson Cariboo Shuswap Wancouver Island Central Vancouver Island Paraser Fraser North Northern Interior Thompson Cariboo Shuswap North Vancouver Island Campbell River Vancouver Island North Vancouver Island Castlegar Interior Kootenay Boundary Okanagan Central Saanich Vancouver Island Central Vancouver Island Central Saanich Vancouver Island South Vancouver Island Charlie Lake Northern Northeast Northeast Interior Thompson Cariboo Shuswap Chemainus Vancouver Island Central Vancouver Island Chetwynd Northern Northeast Fraser Fraser East Christina Lake Interior Thompson Cariboo Shuswap Chemainus Vancouver Island Central Vancouver Island Codistream Interior Thompson Cariboo Shuswap Cobble Hill Vancouver Island Common Vancouv	List of Townships and	Corresponding Healt	h Regions
108 Mile Ranch Interior Thompson Cariboo Shuswap 150 Mile House Interior Thompson Cariboo Shuswap Abbotsford Fraser Fraser Fraser East Alert Bay Vancouver Island North Vancouver Island Armstrong Interior Okanagan Northeran Northeast Beasley Interior Horens Kootenay Boundary Beaver Falls Interior Kootenay Boundary Blue River Interior Thompson Cariboo Shuswap Bowen Island Vancouver Coastal North Shore/Coast Garibaldi Bowser Vancouver Island Central Vancouver Island Burnaby Fraser Fraser North Northern Interior Thompson Cariboo Shuswap Burnaby Fraser Fraser North Northern Interior Thompson Cariboo Shuswap Campbell River Vancouver Island North Vancouver Island Canal Flats Interior East Kootenay Boundary Castlegar Interior Kootenay Boundary Cawston Interior Okanagan Cedar Vancouver Island Central Vancouver Island Central Saanich Vancouver Island Central Vancouver Island Charlie Lake Northern Northeast Chase Interior Thompson Cariboo Shuswap Chemainus Vancouver Island Central Vancouver Island Charlie Lake Northern Northeast Chilliwack Fraser Fraser East Christina Lake Interior Thompson Cariboo Shuswap Clearwater Interior Thompson Cariboo Shuswap Cobble Hill Vancouver Island Central Vancouver Island Comtral Vancouver Island Comox Vancouver Island Central Vancouver Island Contreay Vancouver Island North Vancouver Island Covichan Bay Vancouver Island Central Vancouve	Township Name	Health Authority	Health Services Delivery Area
Abbotsford Fraser Fraser East Alert Bay Vancouver Island North Vancouver Island Armstrong Interior Okanagan Arras Northern Northeast Beasley Interior Kootenay Boundary Beaver Falls Interior Kootenay Boundary Blue River Interior Thompson Caribbo Shuswap Bowen Island Vancouver Coastal North Shore/Coast Garibaldi Bowser Vancouver Island Central Vancouver Island Burnaby Fraser Fraser North Burns Lake Northern Northern Interior Cache Creek Interior Thompson Caribbo Shuswap Campbell River Vancouver Island North Vancouver Island Canal Flats Interior Thompson Caribbo Shuswap Castlegar Interior East Kootenay Castlegar Interior Kootenay Boundary Cawston Interior Okanagan Cedar Vancouver Island Central Vancouver Island Central Saanich Vancouver Island Central Vancouver Island Charlie Lake Northern Northeast Chase Interior Thompson Cariboo Shuswap Chemainus Vancouver Island Central Vancouver Island Chetwynd Northern Northeast Chemainus Vancouver Island Central Vancouver Island Chetwynd Northern Northeast Chilliwack Fraser Fraser East Christina Lake Interior Kootenay Boundary Clearwater Interior Thompson Cariboo Shuswap Cobble Hill Vancouver Island Central Vancouver Island Comox Vancouver Island Central Vancouver Island Cortes Island Vancouver Island North Vancouver Island Cortes Island Vancouver Island North Vancouver Island Cortes Island Vancouver Island Central Vancouver Island Cortes Island Vancouver Island Central Vancouver Island Cortescent Valley Interior East Kootenay Crescent Valley Interior East Kootenay	100 Mile House	Interior	Thompson Cariboo Shuswap
Abbotsford Fraser Fraser East Alert Bay Vancouver Island North Vancouver Island Armstrong Interior Okanagan Arras Northern Northeast Beasley Interior Kootenay Boundary Beaver Falls Interior Thompson Cariboo Shuswap Bowen Island Vancouver Coastal North Shore/Coast Garibaldi Bowser Vancouver Island Central Vancouver Island Burnaby Fraser Fraser North Burns Lake Northern Northern Interior Cache Creek Interior Thompson Cariboo Shuswap Campbell River Vancouver Island North Vancouver Island Canal Flats Interior Thompson Cariboo Shuswap Castlegar Interior East Kootenay Castlegar Interior Kootenay Boundary Cawston Interior Okanagan Cedar Vancouver Island Central Vancouver Island Central Saanich Vancouver Island Central Vancouver Island Charlie Lake Northern Northeast Chase Interior Thompson Cariboo Shuswap Chemainus Vancouver Island Central Vancouver Island Chetwynd Northern Northeast Chetwynd Northern Northeast Chilliwack Fraser Fraser East Christina Lake Interior Kootenay Boundary Clearwater Interior Thompson Cariboo Shuswap Clearwater Interior Thompson Cariboo Shuswap Clearwater Interior Kootenay Boundary Clearwater Interior Thompson Cariboo Shuswap Coble Hill Vancouver Island Central Vancouver Island Coldstream Interior Thompson Cariboo Shuswap Colwood Vancouver Island Central Vancouver Island Comox Vancouver Island North Vancouver Island Courtenay Vancouver Island North Vancouver Island Cowichan Bay Vancouver Island Central Vancouver Island Cowichan Bay Vancouver Island Central Vancouver Island Cowichan Bay Vancouver Island Central Vancouver Island Crescent Valley Interior East Kootenay	108 Mile Ranch	Interior	Thompson Cariboo Shuswap
Alert Bay Vancouver Island North Vancouver Island Armstrong Interior Okanagan Arras Northern Northeast Beasley Interior Kootenay Boundary Interior Kootenay Boundary Blue River Interior Thompson Cariboo Shuswap Bowen Island Vancouver Coastal North Shore/Coast Garibaldi Bowser Vancouver Island Central Vancouver Island Burnaby Fraser Fraser North Burns Lake Northern Northern Interior Thompson Cariboo Shuswap Cambbell River Vancouver Island North Vancouver Island Canal Flats Interior East Kootenay Castlegar Interior Kootenay Boundary Okanagan Central Saanich Vancouver Island Central Vancouver Island Central Saanich Vancouver Island South Vancouver Island Charlie Lake Northern Northeast Chase Interior Thompson Cariboo Shuswap Chemainus Vancouver Island Central Vancouver Island Chetwynd Northern Northeast Christina Lake Interior Thompson Cariboo Shuswap Chemainus Vancouver Island Central Vancouver Island Chetwynd Northern Northeast Christina Lake Interior Thompson Cariboo Shuswap Clearwater Interior Thompson Cariboo Shuswap Cobble Hill Vancouver Island Condox Vancouver Island Contral Vancouver Island Comox Vancouver Island Contral Vancouver Island Comox Vancouver Island Central Vancouver Island Comox Vancouver Island Central Vancouver Island Comox Vancouver Island North Vancouver Island Comox Vancouver Island North Vancouver Island Contrela Vancouver Island Contrela Vancouver Island North Vancouver Island Contrela Vancouver Island Con	150 Mile House	Interior	Thompson Cariboo Shuswap
Armstrong Interior Okanagan Arras Northern Northeast Beasley Interior Kootenay Boundary Beaver Falls Interior Kootenay Boundary Blue River Interior Thompson Cariboo Shuswap Bowen Island Vancouver Coastal North Shore/Coast Garibaldi Bowser Vancouver Island Central Vancouver Island Burnaby Fraser Fraser North Burns Lake Northern Northern Interior Cache Creek Interior Thompson Cariboo Shuswap Campbell River Vancouver Island North Vancouver Island Canal Flats Interior East Kootenay Castlegar Interior Kootenay Boundary Cawston Interior Okanagan Cedar Vancouver Island Central Vancouver Island Central Saanich Vancouver Island South Vancouver Island Charlie Lake Northern Northeast Chase Interior Thompson Cariboo Shuswap Chemainus Vancouver Island Central Vancouver Island Chetwynd Northern Northeast Chilliwack Fraser Fraser East Christina Lake Interior Kootenay Boundary Clearwater Interior Kootenay Boundary Clearwater Interior Kootenay Boundary Clobble Hill Vancouver Island Central Vancouver Island Condot Vancouver Island Central Vancouver Island Comox Vancouver Island North Vancouver Island Comox Vancouver Island North Vancouver Island Comox Vancouver Island North Vancouver Island Courtenay Vancouver Island North Vancouver Island Courtenay Vancouver Island Central Vancouver Island Correscent Valley Interior East Kootenay	Abbotsford	Fraser	Fraser East
Arras Northern Northeast Beasley Interior Kootenay Boundary Beaver Falls Interior Kootenay Boundary Blue River Interior Thompson Cariboo Shuswap Bowen Island Vancouver Coastal North Shore/Coast Garibaldi Bowser Vancouver Island Central Vancouver Island Burnaby Fraser Fraser North Burns Lake Northern Northern Interior Cache Creek Interior Thompson Cariboo Shuswap Campbell River Vancouver Island North Vancouver Island Canal Flats Interior East Kootenay Castlegar Interior Kootenay Boundary Cawston Interior Okanagan Central Saanich Vancouver Island South Vancouver Island Central Saanich Vancouver Island South Vancouver Island Charlie Lake Northern Northeast Chase Interior Thompson Cariboo Shuswap Chemainus Vancouver Island Central Vancouver Island Chetwynd Northern Northeast Chilliwack Fraser Fraser East Christina Lake Interior Kootenay Boundary Clearwater Interior Kootenay Boundary Clearwater Interior Thompson Cariboo Shuswap Cobble Hill Vancouver Island Central Vancouver Island Codistream Interior Montheast Colwood Vancouver Island Central Vancouver Island Comox Vancouver Island North Vancouver Island Comox Vancouver Island North Vancouver Island Cortes Island Vancouver Island North Vancouver Island Courtenay Vancouver Island North Vancouver Island Courtenay Vancouver Island North Vancouver Island Courtenay Vancouver Island Central Vancouver Island Cortes Island North Vancouver Island Cortescent Valley Interior East Kootenay Crescent Valley Interior Kootenay	Alert Bay	Vancouver Island	North Vancouver Island
Beasley Interior Kootenay Boundary Beaver Falls Interior Kootenay Boundary Blue River Interior Thompson Cariboo Shuswap Bowen Island Vancouver Coastal North Shore/Coast Garibaldi Bowser Vancouver Island Central Vancouver Island Burnaby Fraser Fraser North Burns Lake Northern Northern Interior Cache Creek Interior Thompson Cariboo Shuswap Campbell River Vancouver Island North Vancouver Island Canal Flats Interior East Kootenay Castlegar Interior Kootenay Boundary Cawston Interior Okanagan Cedar Vancouver Island Central Vancouver Island Central Saanich Vancouver Island South Vancouver Island Charlie Lake Northern Northeast Chase Interior Thompson Cariboo Shuswap Chemainus Vancouver Island Central Vancouver Island Chetwynd Northern Northeast Chilliwack Fraser Fraser East Christina Lake Interior Kootenay Boundary Clearwater Interior Kootenay Boundary Clearwater Interior Cobble Hill Vancouver Island Coldstream Interior Okanagan Colwood Vancouver Island Central Vancouver Island Comox Vancouver Island South Vancouver Island Comox Vancouver Island South Vancouver Island Comox Vancouver Island South Vancouver Island Comox Vancouver Island Central Vancouver Island Comox Vancouver Island North Vancouver Island Comox Vancouver Island Central Vancouver Island Comox Vancouver Island North Vancouver Island Comox Vancouver Island North Vancouver Island Courtenay Vancouver Island North Vancouver Island Courtenay Vancouver Island Central Vancouver Island Cowichan Bay Vancouver Island Contral Vancouver Island Cowichan Bay Vancouver Island Contral Vancouver Island Coraborok Interior East Kootenay	Armstrong	Interior	Okanagan
Beaver Falls Interior Kootenay Boundary Blue River Interior Thompson Cariboo Shuswap Bowen Island Vancouver Coastal North Shore/Coast Garibaldi Bowser Vancouver Island Central Vancouver Island Burnaby Fraser Fraser North Burns Lake Northern Northern Interior Cache Creek Interior Thompson Cariboo Shuswap Campbell River Vancouver Island North Vancouver Island Canal Flats Interior East Kootenay Castlegar Interior Kootenay Boundary Cawston Interior Okanagan Cedar Vancouver Island Central Vancouver Island Central Saanich Vancouver Island South Vancouver Island Charlie Lake Northern Northeast Chase Interior Thompson Cariboo Shuswap Chemainus Vancouver Island Central Vancouver Island Chetwynd Northern Northeast Chilliwack Fraser Fraser East Christina Lake Interior Kootenay Boundary Clearwater Interior Thompson Cariboo Shuswap Clearwater Interior Kootenay Boundary Clearwater Interior Thompson Cariboo Shuswap Cobble Hill Vancouver Island Central Vancouver Island Coldstream Interior Okanagan Colwood Vancouver Island Central Vancouver Island Comox Vancouver Island North Vancouver Island Coquitlam Fraser Fraser North Cortes Island Vancouver Island North Vancouver Island Courtenay Vancouver Island Central Vancouver Island Courtenay Vancouver Island Central Vancouver Island Courtenay Vancouver Island Central Vancouver Island Cowichan Bay Vancouver Island Central Vancouver Island Corescent Valley Interior Kootenay Boundary Creston Interior East Kootenay	Arras	Northern	Northeast
Blue River Interior Thompson Cariboo Shuswap Bowen Island Vancouver Coastal North Shore/Coast Garibaldi Bowser Vancouver Island Central Vancouver Island Burnaby Fraser Fraser North Northern Northern Interior Cache Creek Interior Thompson Cariboo Shuswap Campbell River Vancouver Island North Vancouver Island Canal Flats Interior Kootenay Boundary Castlegar Interior Kootenay Boundary Cawston Interior Okanagan Central Vancouver Island Central Saanich Vancouver Island South Vancouver Island Charlie Lake Northern Northeast Chase Interior Thompson Cariboo Shuswap Chemainus Vancouver Island Central Vancouver Island Chetwynd Northern Northeast Chilliwack Fraser Fraser East Christina Lake Interior Kootenay Boundary Clearwater Interior Thompson Cariboo Shuswap Chemainus Vancouver Island Central Vancouver Island Codstream Interior Mortheast Chilliwack Fraser Fraser East Cotland Comox Vancouver Island Central Vancouver Island Comox Vancouver Island Comox Vancouver Island Comox Vancouver Island North Vancouver Island Comox Vancouver Island Contral Vancouver Island Conduitlam Fraser Fraser Fraser North Cortes Island Vancouver Island Courtenay Vancouver Island Courtenay Vancouver Island Central Vancouver Island Courtenay Vancouver Island Central Vancouver Island Covichan Bay Vancouver Island Central Vancouver Island Covichan Bay Vancouver Island Central Vancouver Island Central Vancouver Island Covichan Bay Vancouver Island Central Vanco	Beasley	Interior	Kootenay Boundary
Bowen Island Bowser Vancouver Island Burnaby Fraser Fraser Burns Lake Northern Northern Interior Cache Creek Interior Campbell River Castlegar Interior Cadar Vancouver Island Central Vancouver Island Central Vancouver Island Central Vancouver Island Central Vancouver Island North Vancouver Island Central Vancouver Island Central Saanich Charlie Lake Northern Northeast Chase Interior Chemainus Chetwynd Northern Northeast Christina Lake Interior Clearwater Chilliwack Fraser Cherior Interior Chilliwack Christina Lake Interior Cobble Hill Vancouver Island Condod Vancouver Island Condod Vancouver Island Condod Vancouver Island Central Vancouver Island Condod Vancouver Island Condod Vancouver Island Condod Vancouver Island Comox Vancouver Island Condod Coquitlam Fraser Fraser Fraser Sorth Cortes Island Courtenay Vancouver Island Central Vancouver Island Central Vancouver Island Courtenay Vancouver Island Central Vancouver Island C	Beaver Falls	Interior	Kootenay Boundary
Bowser Vancouver Island Burnaby Fraser Fraser Serser North Burns Lake Northern Northern Interior Cache Creek Interior Thompson Cariboo Shuswap Campbell River Vancouver Island North Vancouver Island Canal Flats Interior East Kootenay Castlegar Interior Kootenay Boundary Cawston Interior Okanagan Cedar Vancouver Island Central Vancouver Island Charlie Lake Northern Northeast Chase Interior Thompson Cariboo Shuswap Chemainus Vancouver Island Central Vancouver Island Chetwynd Northern Northeast Chilliwack Fraser Fraser East Christina Lake Interior Kootenay Boundary Clearwater Interior Kootenay Boundary Clearwater Interior Kootenay Boundary Clearwater Interior Thompson Cariboo Shuswap Cobble Hill Vancouver Island Central Vancouver Island Coldstream Interior Okanagan Colwood Vancouver Island Central Vancouver Island Comox Vancouver Island North Vancouver Island Coombs Vancouver Island Central Vancouver Island Coquitlam Fraser Fraser North Cortes Island Vancouver Island North Vancouver Island Courtenay Vancouver Island North Vancouver Island Cowichan Bay Vancouver Island Central Vancouver Island Cowichan Bay Vancouver Island Central Vancouver Island Crescent Valley Interior Kootenay Boundary Creston Interior East Kootenay	Blue River	Interior	Thompson Cariboo Shuswap
Burnaby Fraser Fraser North Burns Lake Northern Northern Interior Cache Creek Interior Thompson Cariboo Shuswap Campbell River Vancouver Island North Vancouver Island Canal Flats Interior East Kootenay Castlegar Interior Kootenay Boundary Cawston Interior Okanagan Cedar Vancouver Island Central Vancouver Island Central Saanich Vancouver Island South Vancouver Island Charlie Lake Northern Northeast Chase Interior Thompson Cariboo Shuswap Chemainus Vancouver Island Central Vancouver Island Chetwynd Northern Northeast Chilliwack Fraser Fraser East Christina Lake Interior Kootenay Boundary Clearwater Interior Thompson Cariboo Shuswap Cobble Hill Vancouver Island Central Vancouver Island Coldstream Interior Thompson Cariboo Shuswap Coldstream Interior Okanagan Colwood Vancouver Island South Vancouver Island Comox Vancouver Island Central Vancouver Island Comox Vancouver Island North Vancouver Island Comox Vancouver Island Central Vancouver Island Comox Vancouver Island North Vancouver Island Comox Vancouver Island North Vancouver Island Coquitlam Fraser Fraser North Cortes Island Vancouver Island North Vancouver Island Courtenay Vancouver Island North Vancouver Island Courtenay Vancouver Island Central Vancouver Island Cowichan Bay Vancouver Island Central Vancouver Island Cowichan Bay Vancouver Island Central Vancouver Island Coranbrook Interior East Kootenay Crescent Valley Interior Kootenay Boundary Creston Interior East Kootenay	Bowen Island	Vancouver Coastal	North Shore/Coast Garibaldi
Burns Lake Northern Northern Interior Cache Creek Interior Thompson Cariboo Shuswap Campbell River Vancouver Island North Vancouver Island Canal Flats Interior East Kootenay Castlegar Interior Kootenay Boundary Cawston Interior Okanagan Cedar Vancouver Island Central Vancouver Island Central Saanich Vancouver Island South Vancouver Island Charlie Lake Northern Northeast Chase Interior Thompson Cariboo Shuswap Chemainus Vancouver Island Central Vancouver Island Chetwynd Northern Northeast Christina Lake Interior Kootenay Boundary Clearwater Interior Thompson Cariboo Shuswap Cobble Hill Vancouver Island Central Vancouver Island Coldstream Interior Thompson Cariboo Shuswap Colwood Vancouver Island Central Vancouver Island Comox Vancouver Island Central Vancouver Island Comox Vancouver Island South Vancouver Island Comox Vancouver Island North Vancouver Island Combs Vancouver Island Central Vancouver Island Combs Vancouver Island North Vancouver Island Combs Vancouver Island Central Vancouver Island Combs Vancouver Island North Vancouver Island Courtenay Vancouver Island North Vancouver Island Courtenay Vancouver Island North Vancouver Island Courtenay Vancouver Island Central Vancouver Island Courtenay Vancouver Island Central Vancouver Island Cowichan Bay Vancouver Island Central Vancouver Island Cowichan Bay Vancouver Island Central Vancouver Island Cranbrook Interior East Kootenay Crescent Valley Interior Kootenay Boundary Creston Interior East Kootenay	Bowser	Vancouver Island	Central Vancouver Island
Cache Creek Interior Thompson Cariboo Shuswap Campbell River Vancouver Island North Vancouver Island Canal Flats Interior East Kootenay Boundary Castlegar Interior Kootenay Boundary Okanagan Cedar Vancouver Island Central Vancouver Island Central Saanich Vancouver Island South Vancouver Island Charlie Lake Northern Northeast Chase Interior Thompson Cariboo Shuswap Chemainus Vancouver Island Central Vancouver Island Chetwynd Northern Northeast Chilliwack Fraser Fraser East Christina Lake Interior Kootenay Boundary Clearwater Interior Thompson Cariboo Shuswap Cobble Hill Vancouver Island Central Vancouver Island Coldstream Interior Okanagan Colwood Vancouver Island South Vancouver Island Comox Vancouver Island Comox Vancouver Island Comox Vancouver Island Conduitam Fraser Fraser North Cortes Island Vancouver Island North Vancouver Island Courtenay Vancouver Island Central Vancouver Island Courtenay Vancouver Island Central Vancouver Island Cowichan Bay Vancouver Island Central Vancouver Island Coranbrook Interior East Kootenay Creston Interior East Kootenay Boundary Creston Interior East Kootenay Boundary Creston Interior East Kootenay	Burnaby	Fraser	Fraser North
Campbell River Vancouver Island Canal Flats Interior East Kootenay Castlegar Interior Kootenay Boundary Cawston Interior Okanagan Cedar Vancouver Island Central Vancouver Island Central Saanich Vancouver Island South Vancouver Island Charlie Lake Northern Northeast Chase Interior Thompson Cariboo Shuswap Chemainus Vancouver Island Central Vancouver Island Chetwynd Northern Northeast Chilliwack Fraser Fraser East Christina Lake Interior Kootenay Boundary Clearwater Interior Thompson Cariboo Shuswap Cobble Hill Vancouver Island Central Vancouver Island Coldstream Interior Okanagan Colwood Vancouver Island South Vancouver Island Comox Vancouver Island Comox Vancouver Island Comox Vancouver Island Conduitam Fraser Fraser North Cortes Island Vancouver Island North Vancouver Island Courtenay Vancouver Island North Vancouver Island Cowichan Bay Vancouver Island Central Vancouver Island Coranbrook Interior East Kootenay Boundary Creston Interior East Kootenay Boundary Creston Interior East Kootenay Creston Interior East Kootenay	Burns Lake	Northern	Northern Interior
Canal Flats Interior East Kootenay Castlegar Interior Kootenay Boundary Cawston Interior Okanagan Cedar Vancouver Island Central Vancouver Island Central Saanich Vancouver Island South Vancouver Island Charlie Lake Northern Northeast Chase Interior Thompson Cariboo Shuswap Chemainus Vancouver Island Central Vancouver Island Chetwynd Northern Northeast Chilliwack Fraser Fraser East Christina Lake Interior Kootenay Boundary Clearwater Interior Thompson Cariboo Shuswap Cobble Hill Vancouver Island Central Vancouver Island Coldstream Interior Okanagan Colwood Vancouver Island South Vancouver Island Comox Vancouver Island North Vancouver Island Coombs Vancouver Island Central Vancouver Island Coombs Vancouver Island North Vancouver Island Coquitlam Fraser Fraser North Cortes Island Vancouver Island North Vancouver Island Courtenay Vancouver Island North Vancouver Island Courtenay Vancouver Island Central Vancouver Island Cowichan Bay Vancouver Island Central Vancouver Island Cranbrook Interior East Kootenay Crescent Valley Interior Kootenay Boundary Creston Interior East Kootenay	Cache Creek	Interior	Thompson Cariboo Shuswap
Castlegar Interior Kootenay Boundary Cawston Interior Okanagan Cedar Vancouver Island Central Vancouver Island Central Saanich Vancouver Island South Vancouver Island Charlie Lake Northern Northeast Chase Interior Thompson Cariboo Shuswap Chemainus Vancouver Island Central Vancouver Island Chetwynd Northern Northeast Chilliwack Fraser Fraser East Christina Lake Interior Kootenay Boundary Clearwater Interior Thompson Cariboo Shuswap Cobble Hill Vancouver Island Central Vancouver Island Coldstream Interior Okanagan Colwood Vancouver Island South Vancouver Island Comox Vancouver Island North Vancouver Island Coombs Vancouver Island Central Vancouver Island Coombs Vancouver Island Central Vancouver Island Coquitlam Fraser Fraser North Cortes Island Vancouver Island North Vancouver Island Courtenay Vancouver Island North Vancouver Island Courtenay Vancouver Island Central Vancouver Island Cowichan Bay Vancouver Island Central Vancouver Island Cranbrook Interior East Kootenay Crescent Valley Interior Kootenay Boundary Creston Interior East Kootenay	Campbell River	Vancouver Island	North Vancouver Island
Cawston Interior Okanagan Cedar Vancouver Island Central Vancouver Island Central Saanich Vancouver Island South Vancouver Island Charlie Lake Northern Northeast Chase Interior Thompson Cariboo Shuswap Chemainus Vancouver Island Central Vancouver Island Chetwynd Northern Northeast Chilliwack Fraser Fraser East Christina Lake Interior Kootenay Boundary Clearwater Interior Thompson Cariboo Shuswap Cobble Hill Vancouver Island Central Vancouver Island Coldstream Interior Okanagan Colwood Vancouver Island South Vancouver Island Comox Vancouver Island North Vancouver Island Comox Vancouver Island Central Vancouver Island Coombs Vancouver Island North Vancouver Island Coquitlam Fraser Fraser North Cortes Island Vancouver Island North Vancouver Island Courtenay Vancouver Island North Vancouver Island Courtenay Vancouver Island Central Vancouver Island Cowichan Bay Vancouver Island Central Vancouver Island Cranbrook Interior East Kootenay Creston Interior East Kootenay	Canal Flats	Interior	East Kootenay
Cedar Vancouver Island Central Vancouver Island Central Saanich Vancouver Island South Vancouver Island Charlie Lake Northern Northeast Thompson Cariboo Shuswap Chemainus Vancouver Island Central Vancouver Island Chetwynd Northern Northeast Chilliwack Fraser Fraser East Christina Lake Interior Kootenay Boundary Clearwater Interior Thompson Cariboo Shuswap Cobble Hill Vancouver Island Central Vancouver Island Coldstream Interior Okanagan Colwood Vancouver Island South Vancouver Island Comox Vancouver Island North Vancouver Island Combs Vancouver Island Central Vancouver Island Comox Vancouver Island North Vancouver Island Coquitlam Fraser Fraser North Cortes Island Vancouver Island North Vancouver Island Courtenay Vancouver Island North Vancouver Island Cowichan Bay Vancouver Island Central Vancouver Island Cowichan Bay Vancouver Island Central Vancouver Island Cranbrook Interior East Kootenay Creston Interior East Kootenay	Castlegar	Interior	Kootenay Boundary
Central Saanich Charlie Lake Northern Northeast Chase Interior Chemainus Chetwynd Chetwynd Chilliwack Fraser Chistina Lake Interior Cobble Hill Coldstream Colwood Vancouver Island Comox Vancouver Island Combs Vancouver Island Combs Vancouver Island Comox Combs Vancouver Island Comox Combs Vancouver Island Comox Combs Vancouver Island Combs Contral Vancouver Island Courtenay Vancouver Island Courtenay Vancouver Island Courtenay Vancouver Island Courtenay Vancouver Island Coentral Vancouver Island Courtenay Vancouver Island Coentral Vancouver Island Courtenay Vancouver Island Coentral Vancouve	Cawston	Interior	Okanagan
Charlie Lake Chase Interior Chemainus Chemainus Chetwynd Chetwynd Chilliwack Chilliwack Christina Lake Christina Lake Choble Hill Coldstream Colwood Comox Comox Vancouver Island Comox Vancouver Island Comox Vancouver Island Comox Vancouver Island Comox Comox Vancouver Island Combs Couttal Vancouver Island Comox Vancouver Island Combs Coquitlam Fraser Fraser Fraser North Cortes Island Courtenay Vancouver Island Coentral Vancouver Island Courtenay Cowichan Bay Vancouver Island Coentral	Cedar	Vancouver Island	Central Vancouver Island
Chase Interior Thompson Cariboo Shuswap Chemainus Vancouver Island Central Vancouver Island Chetwynd Northern Northeast Fraser Fraser East Christina Lake Interior Kootenay Boundary Clearwater Interior Thompson Cariboo Shuswap Cobble Hill Vancouver Island Central Vancouver Island Coldstream Interior Okanagan Colwood Vancouver Island South Vancouver Island Comox Vancouver Island North Vancouver Island Combs Vancouver Island Coquitlam Fraser Fraser North Cortes Island Vancouver Island North Vancouver Island Courtenay Vancouver Island North Vancouver Island Cowichan Bay Vancouver Island Central Vancouver Island Cowichan Bay Vancouver Island Central Vancouver Island Corabrook Interior East Kootenay Kootenay Boundary Creston Interior East Kootenay	Central Saanich	Vancouver Island	South Vancouver Island
Chemainus Chetwynd Chetwynd Northern Northeast Chilliwack Fraser Christina Lake Interior Clearwater Clobble Hill Coldstream Colwood Comox Vancouver Island Coombs Vancouver Island Coombs Vancouver Island Coquitlam Fraser Cortes Island Courtenay Vancouver Island Comox Vancouver Island Contral Vancouver Island Courtenay Vancouver Island Courtenay Vancouver Island Courtenay Cowichan Bay Vancouver Island Contral Va	Charlie Lake	Northern	Northeast
Chetwynd Northern Northeast Chilliwack Fraser Fraser East Christina Lake Interior Kootenay Boundary Clearwater Interior Thompson Cariboo Shuswap Cobble Hill Vancouver Island Central Vancouver Island Coldstream Interior Okanagan Colwood Vancouver Island South Vancouver Island Comox Vancouver Island North Vancouver Island Coombs Vancouver Island Central Vancouver Island Coquitlam Fraser Fraser North Cortes Island Vancouver Island North Vancouver Island Courtenay Vancouver Island North Vancouver Island Cowichan Bay Vancouver Island Central Vancouver Island Cranbrook Interior East Kootenay Crescent Valley Interior Kootenay Boundary Creston Interior East Kootenay	Chase	Interior	Thompson Cariboo Shuswap
Chilliwack Christina Lake Christina Lake Interior Clearwater Clobble Hill Coldstream Colwood Comox Comox Comox Combs Coquitlam Cortes Island Courtenay Cover Island Courtenay Cowichan Bay Coreston Creston Chilliwack Interior Interior Conterior Conterior Chompson Cariboo Shuswap Central Vancouver Island Central Vancouver Island Conterior Cokanagan Conterior Cokanagan Couth Vancouver Island North Vancouver Island Contral Vancouver Island Contral Vancouver Island North Vancouver Island Contral Vancouver Island Central V	Chemainus	Vancouver Island	Central Vancouver Island
Christina Lake Interior Kootenay Boundary Clearwater Interior Thompson Cariboo Shuswap Cobble Hill Vancouver Island Central Vancouver Island Coldstream Interior Okanagan Colwood Vancouver Island South Vancouver Island Comox Vancouver Island North Vancouver Island Coombs Vancouver Island Central Vancouver Island Coquitlam Fraser Fraser North Cortes Island Vancouver Island North Vancouver Island Courtenay Vancouver Island North Vancouver Island Cowichan Bay Vancouver Island Central Vancouver Island Cranbrook Interior East Kootenay Crescent Valley Interior Kootenay Boundary Creston Interior East Kootenay	Chetwynd	Northern	Northeast
Clearwater Cobble Hill Vancouver Island Coldstream Interior Colwood Vancouver Island Comox Vancouver Island Combs Vancouver Island Coquitlam Cortes Island Courtenay Vancouver Island Cowichan Bay Crasbon Vancouver Island Creston Vancouver Island Vancouver Island Vancouver Island Vancouver Island Contral Vancouver Island Contral Vancouver Island North Vancouver Island Contral Vancouver Island Co	Chilliwack	Fraser	Fraser East
Cobble Hill Vancouver Island Central Vancouver Island Coldstream Interior Okanagan Colwood Vancouver Island South Vancouver Island Comox Vancouver Island North Vancouver Island Coombs Vancouver Island Central Vancouver Island Coquitlam Fraser Fraser North Cortes Island Vancouver Island North Vancouver Island Courtenay Vancouver Island North Vancouver Island Cowichan Bay Vancouver Island Central Vancouver Island Cranbrook Interior East Kootenay Crescent Valley Interior Kootenay Boundary Creston Interior East Kootenay	Christina Lake	Interior	Kootenay Boundary
Coldstream Colwood Vancouver Island Comox Vancouver Island Coombs Vancouver Island Coquitlam Cortes Island Vancouver Island Courtenay Cowichan Bay Cranbrook Crescent Valley Creston Interior Interior Okanagan South Vancouver Island Courth Vancouver Island Central Vancouver Island Central Vancouver Island North Vancouver Island Central Vancouver Island Central Vancouver Island Central Vancouver Island Central Vancouver Island East Kootenay Kootenay Boundary East Kootenay	Clearwater	Interior	Thompson Cariboo Shuswap
Colwood Vancouver Island South Vancouver Island Comox Vancouver Island North Vancouver Island Coombs Vancouver Island Central Vancouver Island Coquitlam Fraser Fraser North Cortes Island Vancouver Island North Vancouver Island Courtenay Vancouver Island North Vancouver Island Cowichan Bay Vancouver Island Central Vancouver Island Cranbrook Interior East Kootenay Crescent Valley Interior Kootenay Boundary Creston Interior East Kootenay	Cobble Hill	Vancouver Island	Central Vancouver Island
Comox Vancouver Island North Vancouver Island Coombs Vancouver Island Central Vancouver Island Coquitlam Fraser Fraser North Cortes Island Vancouver Island North Vancouver Island Courtenay Vancouver Island North Vancouver Island Cowichan Bay Vancouver Island Central Vancouver Island Cranbrook Interior East Kootenay Crescent Valley Interior Kootenay Boundary Creston Interior East Kootenay	Coldstream	Interior	Okanagan
CoombsVancouver IslandCentral Vancouver IslandCoquitlamFraserFraser NorthCortes IslandVancouver IslandNorth Vancouver IslandCourtenayVancouver IslandNorth Vancouver IslandCowichan BayVancouver IslandCentral Vancouver IslandCranbrookInteriorEast KootenayCrescent ValleyInteriorKootenay BoundaryCrestonInteriorEast Kootenay	Colwood	Vancouver Island	South Vancouver Island
Coquitlam Fraser Fraser North Cortes Island Vancouver Island North Vancouver Island Courtenay Vancouver Island North Vancouver Island Cowichan Bay Vancouver Island Central Vancouver Island Cranbrook Interior East Kootenay Crescent Valley Interior Kootenay Boundary Creston Interior East Kootenay	Comox	Vancouver Island	North Vancouver Island
Cortes Island Courtenay Vancouver Island North Vancouver Island North Vancouver Island North Vancouver Island Cowichan Bay Vancouver Island Central Vancouver Island Cranbrook Interior Crescent Valley Interior Interior Interior East Kootenay Creston Interior East Kootenay	Coombs	Vancouver Island	Central Vancouver Island
Courtenay Vancouver Island North Vancouver Island Cowichan Bay Vancouver Island Central Vancouver Island Cranbrook Interior East Kootenay Crescent Valley Interior Kootenay Boundary Creston Interior East Kootenay	Coquitlam	Fraser	Fraser North
Cowichan Bay Vancouver Island Central Vancouver Island Cranbrook Interior East Kootenay Crescent Valley Interior Kootenay Boundary Creston Interior East Kootenay	Cortes Island	Vancouver Island	North Vancouver Island
Cranbrook Interior East Kootenay Crescent Valley Interior Kootenay Boundary Creston Interior East Kootenay	Courtenay		North Vancouver Island
Crescent Valley Interior Kootenay Boundary Creston Interior East Kootenay	•	Vancouver Island	Central Vancouver Island
Creston Interior East Kootenay	Cranbrook	Interior	East Kootenay
,	Crescent Valley	Interior	Kootenay Boundary
Cultus Lake Fraser Fraser Fast	Creston	Interior	East Kootenay
Cultus Lake Traser Last	Cultus Lake	Fraser	Fraser East

List of Townships and	Corresponding Healt	h Regions
Township Name	Health Authority	Health Services Delivery Area
Cumberland	Vancouver Island	North Vancouver Island
Dawson Creek	Northern	Northeast
Dease Lake	Northern	Northwest
Delta	Fraser	Fraser South
Duncan	Vancouver Island	Central Vancouver Island
Edgewood	Interior	Kootenay Boundary
Elkford	Interior	East Kootenay
Enderby	Interior	Okanagan
Errington	Vancouver Island	Central Vancouver Island
Esquimalt	Vancouver Island	South Vancouver Island
Fairmont Hot Springs	Interior	East Kootenay
Falkland	Interior	Thompson Cariboo Shuswap
Fort Nelson	Northern	Northeast
Fort St. James	Northern	Northern Interior
Fort St. John	Northern	Northeast
Gabriola Island	Vancouver Island	Central Vancouver Island
Galiano Island	Vancouver Island	South Vancouver Island
Gibsons	Vancouver Coastal	North Shore/Coast Garibaldi
Gillies Bay	Vancouver Coastal	North Shore/Coast Garibaldi
Gold River	Vancouver Island	North Vancouver Island
Golden	Interior	East Kootenay
Grand Forks	Interior	Kootenay Boundary
Harrison Hot Springs	Fraser	Fraser East
Норе	Fraser	Fraser East
Horsefly	Interior	Thompson Cariboo Shuswap
Houston	Northern	Northwest
Invermere	Interior	East Kootenay
Isle Pierre	Northern	Northern Interior
Kamloops	Interior	Thompson Cariboo Shuswap
Kaslo	Interior	Kootenay Boundary
Kelowna	Interior	Okanagan
Kent	Fraser	Fraser East
Kimberley	Interior	East Kootenay
Kispiox	Northern	Northwest
Kitamaat Village	Northern	Northwest
Kitimat	Northern	Northwest
Kitseguecla (Gitsegukla)	Northern	Northwest
Lac La Hache	Interior	Thompson Cariboo Shuswap
Ladysmith	Vancouver Island	Central Vancouver Island
Lake Country, District Of	Interior	Okanagan
Lake Cowichan	Vancouver Island	Central Vancouver Island

List of Townships and	Corresponding Healt	th Regions
Township Name	Health Authority	Health Services Delivery Area
Langford	Vancouver Island	South Vancouver Island
Langley	Fraser	Fraser South
Lantzville	Vancouver Island	Central Vancouver Island
Lee Creek	Interior	Thompson Cariboo Shuswap
Lillooet	Interior	Thompson Cariboo Shuswap
Lions Bay	Vancouver Coastal	North Shore/Coast Garibaldi
Logan Lake	Interior	Thompson Cariboo Shuswap
Lumby	Interior	Okanagan
Mabel Lake	Interior	Okanagan
Mackenzie	Northern	Northern Interior
Madeira Park	Vancouver Coastal	North Shore/Coast Garibaldi
Malakwa	Interior	Thompson Cariboo Shuswap
Maple Ridge	Fraser	Fraser North
Mayne Island	Vancouver Island	South Vancouver Island
Merritt	Interior	Thompson Cariboo Shuswap
Mill Bay	Vancouver Island	Central Vancouver Island
Mission	Fraser	Fraser East
Nakusp	Interior	Kootenay Boundary
Nanaimo	Vancouver Island	Central Vancouver Island
Nanoose Bay	Vancouver Island	Central Vancouver Island
Nelson	Interior	Kootenay Boundary
New Denver	Interior	Kootenay Boundary
New Hazelton	Northern	Northwest
New Westminster	Fraser	Fraser North
North Cowichan	Vancouver Island	Central Vancouver Island
North Vancouver	Vancouver Coastal	North Shore/Coast Garibaldi
Oak Bay	Vancouver Island	South Vancouver Island
Okanagan Falls	Interior	Okanagan
Olalla	Interior	Okanagan
Oliver	Interior	Okanagan
Osoyoos	Interior	Okanagan
Parksville	Vancouver Island	Central Vancouver Island
Peachland	Interior	Okanagan
Pemberton	Vancouver Coastal	North Shore/Coast Garibaldi
Pender Island	Vancouver Island	South Vancouver Island
Penticton	Interior	Okanagan
Pink Mountain	Northern	Northeast
Pitt Meadows	Fraser	Fraser North
Port Alberni	Vancouver Island	Central Vancouver Island
Port Alice	Vancouver Island	North Vancouver Island
Port Coquitlam	Fraser	Fraser North

List of Townships and	Corresponding Healt	h Regions
Township Name	Health Authority	Health Services Delivery Area
Port Hardy	Vancouver Island	North Vancouver Island
Port Mcneill	Vancouver Island	North Vancouver Island
Port Moody	Fraser	Fraser North
Powell River	Vancouver Coastal	North Shore/Coast Garibaldi
Prince George	Northern	Northern Interior
Prince Rupert	Northern	Northwest
Princeton	Interior	Okanagan
Prophet River	Northern	Northeast
Quadra Island	Vancouver Island	North Vancouver Island
Qualicum Beach	Vancouver Island	Central Vancouver Island
Queen Charlotte City	Northern	Northwest
Quesnel	Northern	Northern Interior
Radium Hot Springs	Interior	East Kootenay
Revelstoke	Interior	Thompson Cariboo Shuswap
Richmond	Vancouver Coastal	Richmond
Roberts Creek	Vancouver Coastal	North Shore/Coast Garibaldi
Rock Creek	Interior	Kootenay Boundary
Saanich	Vancouver Island	South Vancouver Island
Salmo	Interior	Kootenay Boundary
Salmon Arm	Interior	Thompson Cariboo Shuswap
Salt Spring Island	Vancouver Island	South Vancouver Island
Sayward	Vancouver Island	North Vancouver Island
Sechelt	Vancouver Coastal	North Shore/Coast Garibaldi
Seton Portage	Interior	Thompson Cariboo Shuswap
Shawnigan Lake	Vancouver Island	Central Vancouver Island
Sicamous	Interior	Thompson Cariboo Shuswap
Smithers	Northern	Northwest
Sointula	Vancouver Island	North Vancouver Island
Sooke	Vancouver Island	South Vancouver Island
South Slocan	Interior	Kootenay Boundary
South Wellington	Vancouver Island	Central Vancouver Island
Sparwood	Interior	East Kootenay
Squamish	Vancouver Coastal	North Shore/Coast Garibaldi
Sullivan Bay	Vancouver Island	North Vancouver Island
Summerland	Interior	Okanagan
Surrey	Fraser	Fraser South
Terrace	Northern	Northwest
Trail	Interior	Kootenay Boundary
Tumbler Ridge	Northern	Northeast
Ucluelet	Vancouver Island	Central Vancouver Island
Vancouver	Vancouver Coastal	Vancouver

List of Townships and Corresponding Health Regions							
Township Name	Health Authority	Health Services Delivery Area					
Vanderhoof	Northern	Northern Interior					
Vernon	Interior	Okanagan					
Victoria	Vancouver Island	South Vancouver Island					
West Kelowna	Interior	Okanagan					
West Vancouver	Vancouver Coastal	North Shore/Coast Garibaldi					
Whisky Creek	Vancouver Island	Central Vancouver Island					
Whistler	Vancouver Coastal	North Shore/Coast Garibaldi					
White Rock	Fraser	Fraser South					
Williams Lake	Interior	Thompson Cariboo Shuswap					
Winlaw	Interior	Kootenay Boundary					
Wonowon	Northern	Northeast					
Yale	Fraser	Fraser East					
Ymir	Interior	Kootenay Boundary					
Youbou	Vancouver Island	Central Vancouver Island					
Zeballos	Vancouver Island	North Vancouver Island					